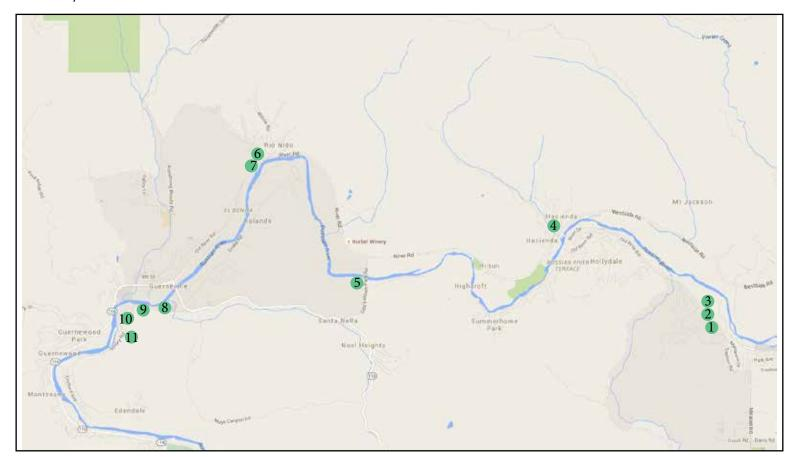
Have You Seen the River Lately?

This is a map of where these pictures were taken, from Forestville to downstream of Guerneville. Locations are approximate. The dates are May 20 and May 21, 2015.

- 1. Mirabel
- 2. Steelhead Beach
- 3. Children's Beach
- 4. Hacienda Bridge
- 5. Odd Fellow's Park Bridge
- 6. Rio Nido
- 7. Rio Nido
- 8. Neely Road (Johnson's Beach)
- 9. Neely Road
- 10. Neely Road
- 11. Neely Road




1. Mirabel






2. Steelhead Beach






3. Children's Beach









4. Hacienda Bridge




Looking upstream from Hacienda Bridge



5. Odd Fellow's Park Bridge





7. Rio Nido #2












8. Neeley Rd. (Johnson's Beach)




9. Neeley Rd.



10. Neeley Rd.





11. Neeley Rd.



